

Device type	SPL-500	SPL-1500	SPL-500E	
Туре	pulsed precise scan technology			
Color	Grey	Grey	White	
Scanning Range	1.5 ~ 620m	1.5 ~ 1500 m	1.5~370m	
	(100% reflectivity on white)	(100% reflectivity on white)	(100% reflectivity on white)	
Scanning Accuracy	5 mm @ 100 m	3 mm @ 100 m	5 mm @ 100 m	
Scan Rate	1,200,000 pts/sec	2,000,000 pts/sec	500,000 pts/sec	
Angular Accuracy	0.001° (H./V.)			
Scanning FOV	360° (H.) & 300° (V.)			
Laser Class	Class1 eye-safe (in accordance with IEC 60825-1:2014)			
Laser Wavelength	1550 nm, invisible			
Laser Beam Divergence	0.3 mrad (1/e)			
Interface	USB 3.0, external power supply, Ethernet			
Data Storage	USB 3.0 flash drive 128 GB (as default)			
Imaging Resolution	inbuilt(24.6 MP in total, 2 x 12.3 MP)			
Scanning Control	on-board 5-inch HDR (720x1280) color touch display or			
	web interface remote control on tablet/smartphone			
Dual-axis Compensator	compensating range±10°	compensating range±15°;	compensating range±10°	
		compensating accuracy 0.008°		
Sensor	altimeter	integrated, height relative	N/A	
		(to a fixed point) to detect		
	IMU Inertial navigation System			
	compass	integrated, orientation to detect	N/A	
	GNSS	integrated tracking GPS(L1)&	N/A	
		Beidou(B1) dual-constellation		
Power Supply	rechargeable battery (as default); external supply by 19V DC			
Power Consumption	25 W (while scanning)			
Battery Endurance	max. 4 h per unit (one unit needed for operation only)			
Operating Temperature	-20°C ~ +60°C			
Storage Temperature	-35°C ~ +70°C			
Humidity Resistance	non-condensing			
Ingress Protection	IP54	IP64	IP54	
	(in accordance with IEC 60529)	(in accordance with IEC 60529)	(in accordance with IEC 60529	
Net Weight	6 kg (without battery); 6.45 kg (with battery)			
Dimension	247x107x202mm			

Configuration

No.	Item	Description	Quantity
	THE SALES	standard configuration	
1	3D Laser Scanner Unit	model: SPL-500	1
2	Lens Protective Cover		1
3	USB Flash Drive	USB 3.1, 256 GB	1
4	Rechargeable Battery	28.8 V, 344 mAh, 97.92 Wh	2
5	Battery Charger	9	1
6	Charger Adapter		1
7	Carrying Case		1
8	Lightweight Tripod	packed with a soft bag	1
9	Software Dongle Key	for post-processing	1
	BERT OF A A	AcuteLas Studio	
4	- 100	optional accessories	
10	scanner sphere	6 nos. as one set, packed in	6
	229963030	a separate case ready to place	
	17 P S 1 - 15 See S	in front and behind both	
11	Backpack		1





SOUTH SURVEYING & MAPPING TECHNOLOGY CO., LTD.

Add: South Geo-information Industrial Park, No.39 Si Cheng Rd, Guangzhou, China Tel: +86-20-23380888 Fax: +86-20-23380800 E-mail: mail@southsurvey.com export@southsurvey.com http://www.southinstrument.com

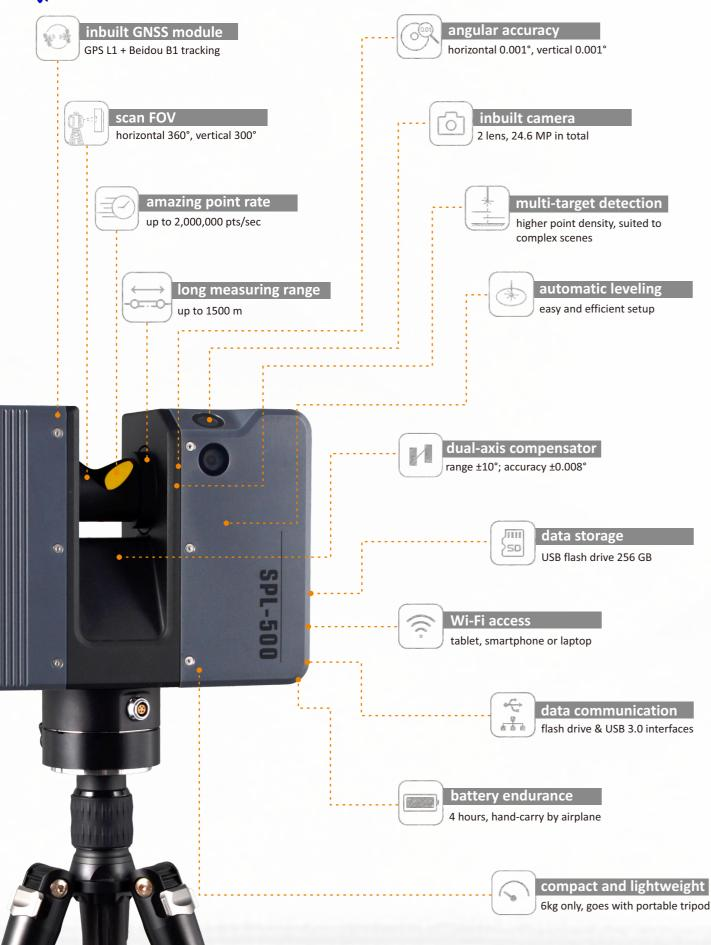


3D Laser Scanner

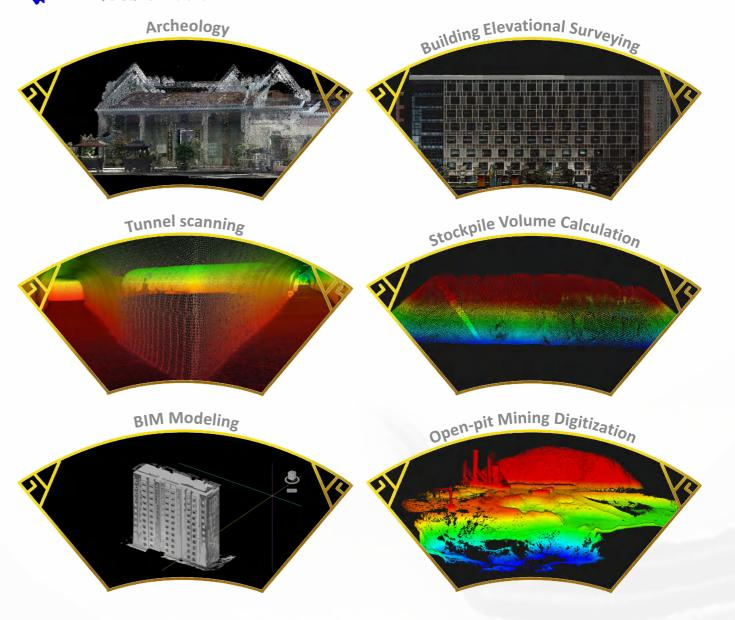
SPL-500/SPL-1500/SPL-500E
Highly cost-effective high precision 3D laser scanner





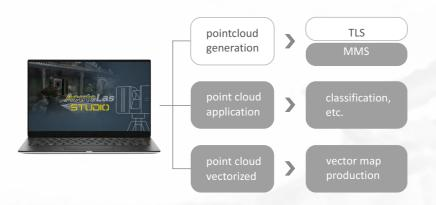








Post-processing software-AcuteLas Studio



- Data Pre-process
- Point Cloud Classification
- Lasergrammetric Vectorized Mapping
- Building Elevational Drawing
- Volume Calculation
- Sectional Data Extraction
- Underground Structure Calculation
- Auto Global Registration (las/e57/xyz)
- Point Cloud Correction

Note: the grey-box parts above are functional add-ins